

## **DRIVING DIRECTIONS**

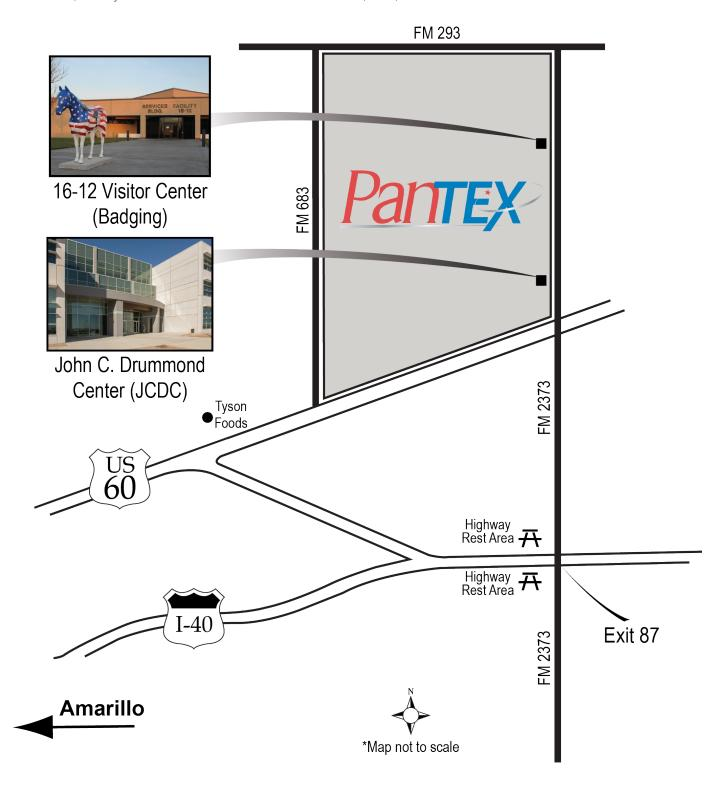
## FROM AMARILLO

Take I-40 East to FM 2373 (Exit 87).

After exiting I-40, bear left to a stop sign. Turn left on to FM 2373.

Go approximately 6 miles on FM 2373 - pass over US Highway 60 - Pantex is on the left.

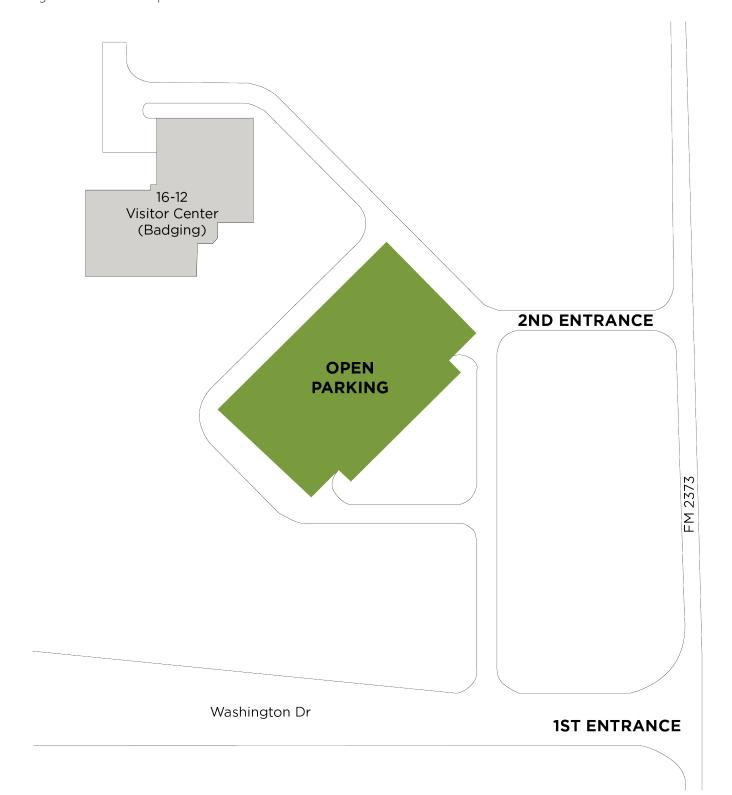
- a) Take the second entrance and park at Building 16-12 Visitor Center for badging.
- b) Meet your POC at the John C. Drummond Center (JCDC).



## PARKING MAP



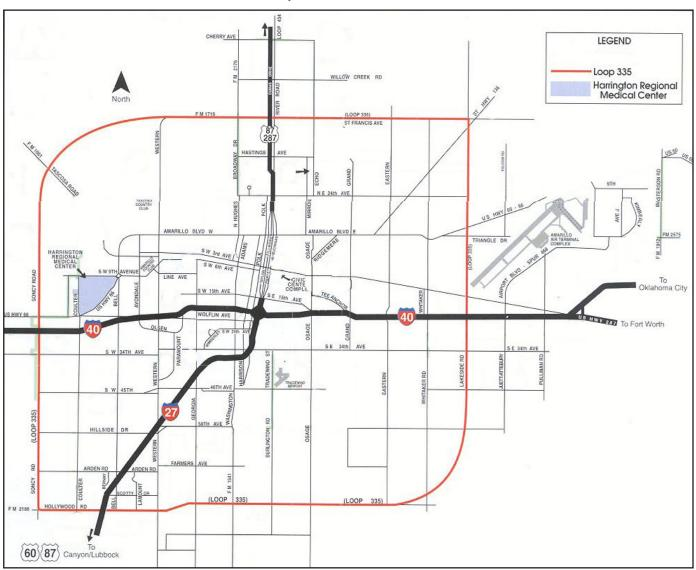
Take the second entrance and park at Building 16-12 Services Facility. It is open parking except for state handicap and government vehicle spots.



## **AMARILLO AREA MAP**



Pantex is located to the east toward Oklahoma City.



Map courtesy of Amarillo Convention & Visitor Council.